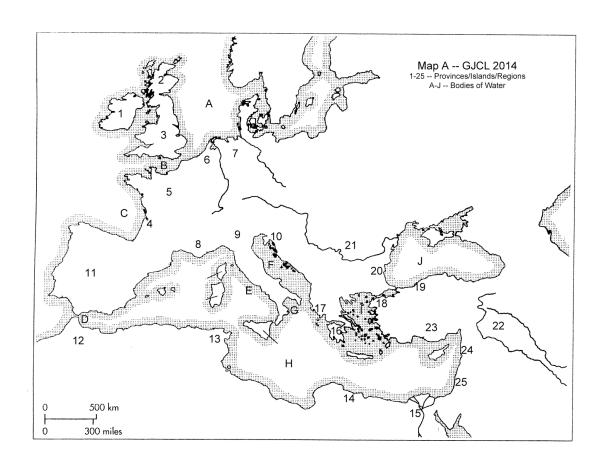
2014 GJCL

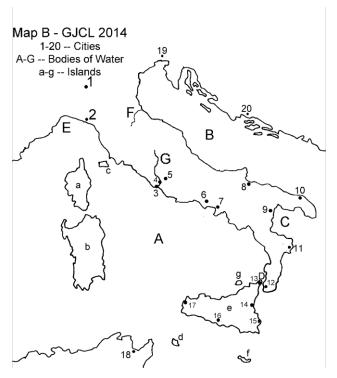
Ancient Geography Exam

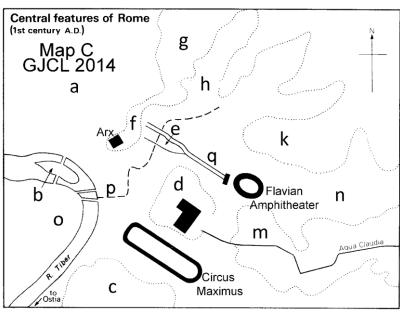
Although you may write on this exam, only the answers marked on the SCANTRON® will be scored. Please darken the bubble completely and make clean erasures.

Part 1	Use Map A to answer questions 1-15.			
	The Romans called it Mare Nostrum or Mare Int	ernum		
1.	A. A B. H	C. E	D.	_
2	Alexandria was located in <u>Aegyptus</u> .	C. E	D.	Г
۷.	A. 12 B. 13	C. 14	D	15
2			D.	13
5.	Quinctilius Varus suffered ignominious defeat in A. 7 B. 5	C. 8	D.	9
1	Caesar made an expedition to <u>Britannia</u> in 55 CE		D.	9
4.	A. 1 B. 3	 C. 5	D	7
_	Agricola won a major victory at Mons Graupius i		D.	,
٦.	A. 1 B. 6	C. 2	D	1
6.	Hannibal's hatred of Rome was fomented in and		D.	4
0.	A. 12 B. 11	C. 14	D.	13
7	The ancient city of Troy was located in the Roma		D.	13
7.	A. 22 B. 20	C. 18	D.	16
0	Caesar's troops led a campaign against the Vene	0. 20	D.	10
0.	A. 9 B. 8	C. 5	D.	4
9.	The island of Creta was part of a Roman province		D.	4
Э.	A. 16 B. 14	C. 15	D.	23
10.	Judaea was made a province during the reign of		υ.	23
10.	A. 24 B. 25	C. 15	D.	22
11.	Claudius annexed <u>Mauretania</u> as a Roman provi		υ.	~~
11.	A. 13 B. 21	C. 24	D.	12
12	Ovid was exiled to Tomis in Moesia.	S. 21	٥.	
	A. 21 B. 20	C. 24	D.	22
13.	Pliny was the governor of <u>Bithynia et Pontus</u>	S		
	A. 17 B. 18	C. 19	D.	20
14.	Pontus Euxinus was so named in hopes that it w			
	A. E B. J	C. F	D.	Α
15.	The province of Macedonia was annexed in 146			
	A. 10 B. 17	C. 16	D.	21
Part 2:	Use Map B to answer questions 16-30.			
16.	Pompeii was destroyed by Mt. Vesuvius in 79 CE	<u>.</u>		
	A. 3 B. 7	C. 8	D.	9
17.	Flumen Tiberis played an important role in Rom	e's economy.		
	A. C B. D	C. F	D.	G
18.	Travellers wishing to sail to Greece often left fro	om <u>Brundisium</u> .		
	A. 8 B. 9	C. 10	D.	11
19.	Mare Tyrrhenum derives its name from the Gree	ek word for the Etruscans.		
	A. A B. B	C. C	D.	Ε
20.	Claudius expanded Ostia in 42 CE.			
	A. 2 B. 3	C. 8	D.	20
21.	Caesar stationed his army near the Rubico.			
	A. B B. E	C. F	D.	G
22.	The original terminus of the Via Appia was Capu	<u>a</u> .		
	A. 5 B. 6	C. 8	D.	11
23.	Herodotus called Corsica by the name of Kurnos			
	A. a B. b	C. e	D.	f
24.	The battle at Agrigentum was the first pitched b	attle of the First Punic War.		
	A. 13 B. 16	C. 17	D.	18

25.	<u>Mediolanum</u> was rounded by the Celtic tribe, the insubres, ar	oun	U BUU BCE.					
	A. 1 B. 2	C.	19	D.	20			
26.	Hadrian had a villa at <u>Tibur</u> .							
	A. 2 B. 5	C.	12	D.	13			
27.	Archimedes drew circles on the beach at <u>Syracusae</u> .							
	A. 11 B. 13	C.	15	D.	17			
28	Recent excavations have revealed an acropolis at <u>Cossyra</u> .	О.	13	٥.				
20.	_	C.	t	Ь	σ.			
20		C.	I	D.	В			
29.	Aquilea was besieged by Alaric and the Visigoths in 401 CE.	_	10	_				
	A. 2 B. 8	C.	19	D.	20			
30.	King Pyrrhus fought a battle against the Romans at <u>Heraclea</u> .							
	A. 8 B. 9	C.	10	D.	11			
	Use Map C To answer questions 31-35.							
31.	Romulus is said to have seen twelve vultures while sitting on	the <u>f</u>	<u>Palatine Hill</u> .					
	A. c B. d	C.	f	D.	g			
32.	The Pantheon was located in the <u>Campus Martius</u> .							
	A. a B. e	C.	n	D.	0			
33.	Rickety tenements were located in the <u>Subura</u>							
	A. c B. b	C.	h	D.	n			
34.	According to legend, during the reign of Tullus Hostilius the en			was	resettled on the Caelian Hill			
	A. g B. k	C.		D.				
35.		_						
55.	A. b B. e	C.		D.	a			
	Λ. υ	C.	ρ	υ.	Ч			
Dart 1:	Answer those general guestions without the aid of a man							
	art 4: Answer these general questions without the aid of a map.							
36.	In what direction would one sail when travelling from Athens			_				
	A. north B. south	C.	east	υ.	west			
37.	What mountain range divides Hispania and Gallia?	_		_	_			
	A. Pyrenees B. Alps		Appenines	D.	Caucasus			
38.	What is the name of the region of Italy in which Roma is locat							
	A. Latium B. Etruria		Liguria	D.	Campania			
39.	Which of the following town is not in the vicinity of Mt. Vesuv	⁄ius						
	A. Oplontis B. Herculaneum	C.	Arpinum	D.	Stabiae			
40.	Which city is farthest south?							
	A. Carthage B. Athens	C.	Alexandria	D.	Rome			
41.	Which of the following is NOT located in the Peloponnese?							
	A. Sparta B. Corinth	C.	Argos	D.	Delphi			
42.	What sea takes its name from the legendary father of Theseu		J		•			
	A. Aegean B. Ionian		Adriatic	D	Sporades			
43	What is the port city of Athens?	О.	7.0					
٦3.	A. Megara B. Piraeus	C	Thebes	D	Epidaurus			
11	In what region of ancient Greece is Sparta located?	C.	THEBES	υ.	Epidadius			
44.	A. Arcadia B. Attica	_	Lacania	D	Elic			
45		C.	Laconia	υ.	Elis			
45.	Which of the following provinces is furthest north?	_		_				
	A. Narbonensis B. Belgica		Illyricum	υ.	Pannonia			
46.	In what direction would the legendary Pheidippides have run							
	A. northeast B. southeast	C.	northwest	D.	southwest			
47.	What island lies off the coast of ancient Troy?							
	A. Scyros B. Cynthos	C.	Naxos	D.	Tenedos			
48.	Which of the following is NOT part of the Cyclades?							
	A. Paros B. Leucas	C.	Delos	D.	Ceos			
49.	On what island was the ancient city of Chalcis located?							
	A. Lemnos B. Samothrace	C.	Euboea	D.	Samos			
50.	Which of the following provinces extends furthest East?							
- "	A. Raetia B. Noricum	C.	Dalmatia	D.	Dacia			







Geography Exam 2014

- 1. B
- 2. D
- 3. A
- 4. B
- 5. C
- 6. D
- 7. C
- 8. D
- 9. B
- 10. B
- 11. D
- 12. B
- 13. C
- 14. B
- 15. B
- 16. B
- 17. D
- 18. C
- 19. A
- 20. B
- 21. C
- 22. B
- 23. A
- 24. B
- 25. A
- 26. B
- 27. C
- 28. B
- 29. C
- 30. B
- 31. B 32. A
- 33. C
- 34. C
- 35. C
- 36. B
- 37. A
- 38. A
- 39. C
- 40. C
- 41. D
- 42. A
- 43. B
- 44. C
- 45. B
- 46. D
- 47. D
- 48. B
- 49. C
- 50. D